



1 Pailroad tracks







(4) industrial site



(5) Vacant industrial building





(7) Piverfront industrial site



INDUSTRIAL

®Detroit Edison

UTILITY





NORTH

DETROIT RIVER

PARK

US STEEL NORTH

C2 - POTENTIAL PLAZA SITE

DETROIT RIVER INTERNATIONAL CROSSING

Location: East side of Marton Avenue; City of Ecorse

Plaza Size: Approximately 110 acres

This site is part of the existing and operating US Steel complex and is immediately north of the plant complex. Its east property line fronts on the Detroit River. The as was properly in the order of a bandoned in-dustrial buildings. However, a portion of the site that force on the river contains a marina and several best stips. The west side of the site is bordened by rail and undeveloped land. To the north of the site is a park and






LEGEN	LEGEND				
В	Ganle	P	Parks		
FA	Federal	SEN	Senior Services		
L	Laundromet	AA	Avoidance Area		
M	Museum	СТИН	CityHall		
PW	Places of Worship	HMLS	Homeless Shelter		
SHOP	Shopping	MED	Medical Fadily		
TPP	Third Party Places	PS	Police Station		
CEM	Centery	8C	School		
FS	Fire Stations	OA	OpportunityArea		
18	Library				

THE CORRADINO GROUP

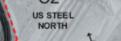




PARK



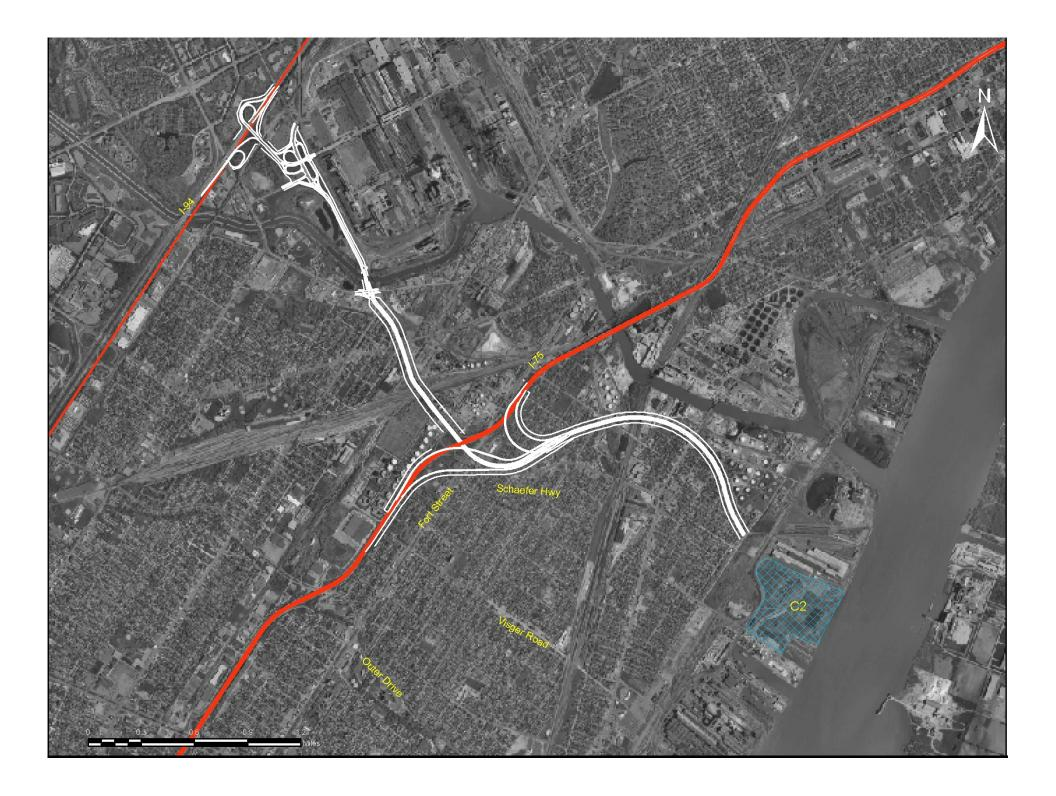
INDUSTRIAL

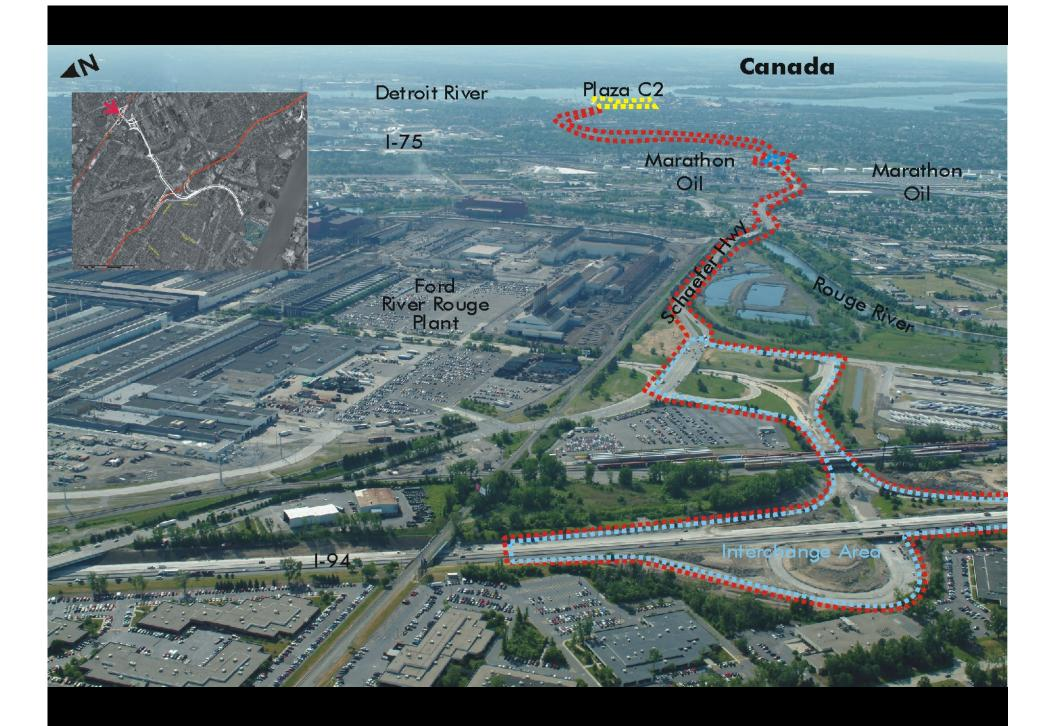




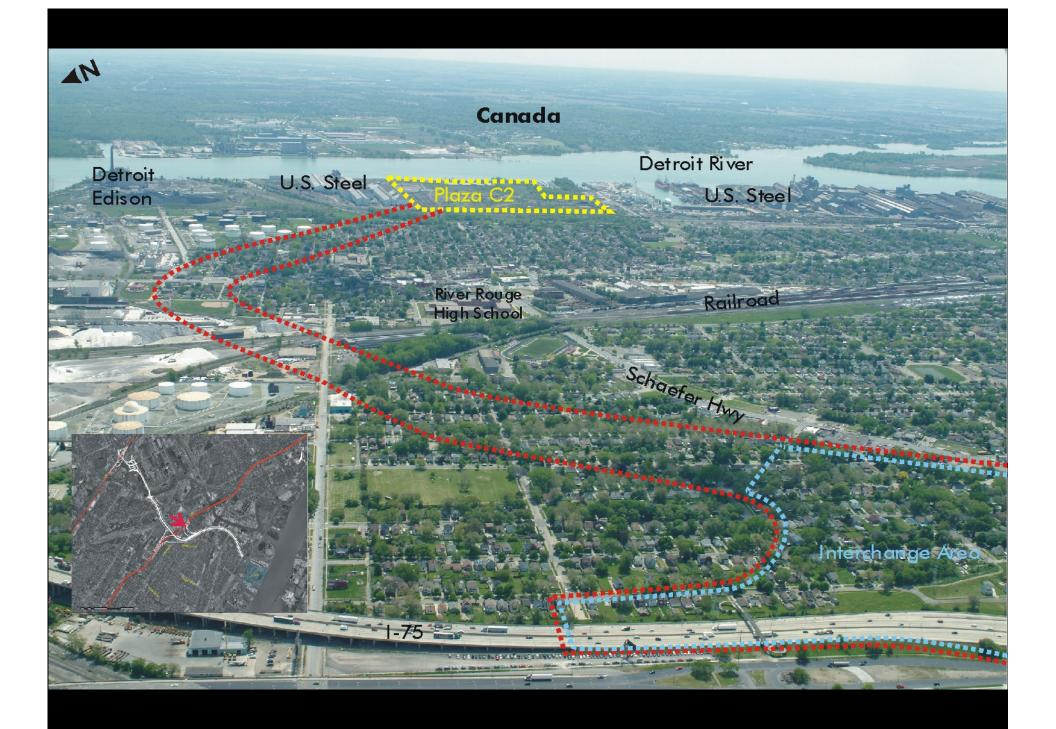


C2 Schaefer: I-94 North to Plaza











1 Pailroad tracks







(4) industrial site



(5) Vacant industrial building





(7) Piverfront industrial site



INDUSTRIAL

®Detroit Edison

UTILITY





NORTH

DETROIT RIVER

PARK

US STEEL NORTH

C2 - POTENTIAL PLAZA SITE

DETROIT RIVER INTERNATIONAL CROSSING

Location: East side of Marton Avenue; City of Ecorse

Plaza Size: Approximately 110 acres

This site is part of the existing and operating US Steel complex and is immediately north of the plant complex. Its east property line fronts on the Detroit River. The as was properly in the order of a bandoned in-dustrial buildings. However, a portion of the site that force on the river contains a marina and several best stips. The west side of the site is bordened by rail and undeveloped land. To the north of the site is a park and






LEGEN	LEGEND				
В	Ganle	P	Parks		
FA	Federal	SEN	Senior Services		
L	Laundromet	AA	Avoidance Area		
M	Museum	СТИН	CityHall		
PW	Places of Worship	HMLS	Homeless Shelter		
SHOP	Shopping	MED	Medical Fadily		
TPP	Third Party Places	PS	Police Station		
CEM	Centery	8C	School		
FS	Fire Stations	OA	OpportunityArea		
18	Library				

THE CORRADINO GROUP






PARK



INDUSTRIAL



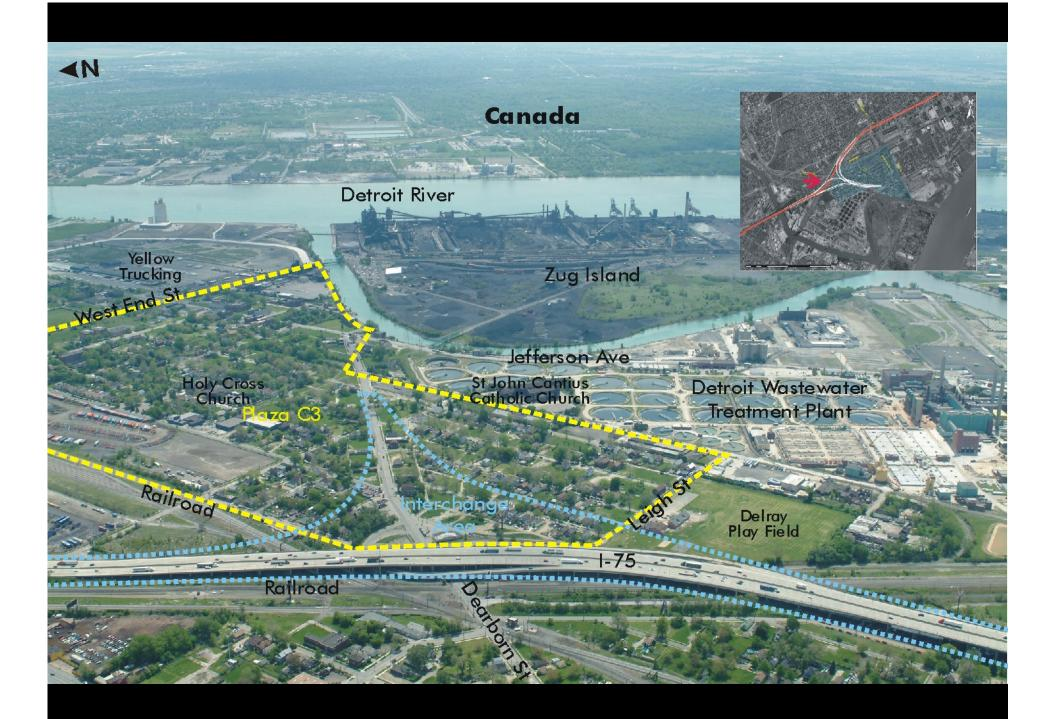




C3 Delray West







1 West End Street

② Truck cargo



③Open field









INDUSTRIAL



C3

DELRAY

WEST





DELRAY WEST C3 - POTENTIAL PLAZA SITE

DETROIT RIVER INTERNATIONAL CROSSING

Location: South of Rail Way Road, West of West End Street, East of Dearborn Street, City of Detroit

Plaza Size: Approximately 206.31 acres

This area contains primarily single family detached houses on small residential tids. There are vacant residential to the control of the cont rail line that forms the northern edge of the potential site.





P Parks FA Federal SEN Senior Services L Laundromet AA Avoidance Area M Numum CTYH Cay Hull

PW Places of Worship HMLS Homeless Shelter SHOP Shopping MED Medical Fadily PS Police Station TPP Third Party Places

CEM Cemetery FS Fire Stations

SC School OA OpportunityArea

Potential Proposed Plaza Site








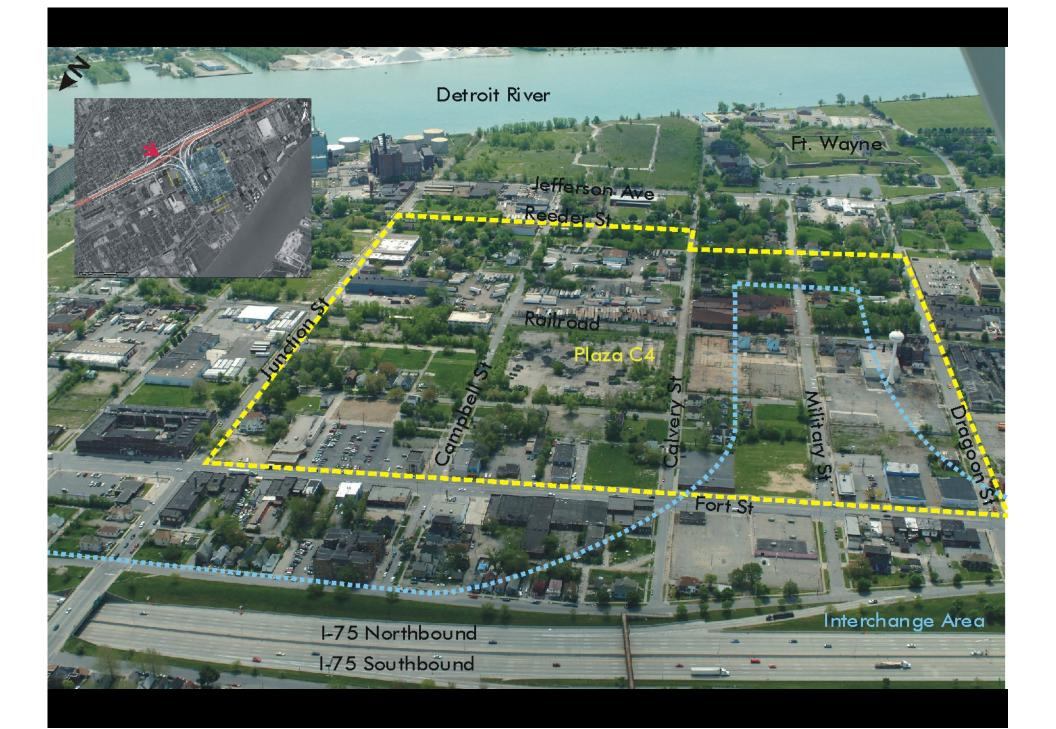


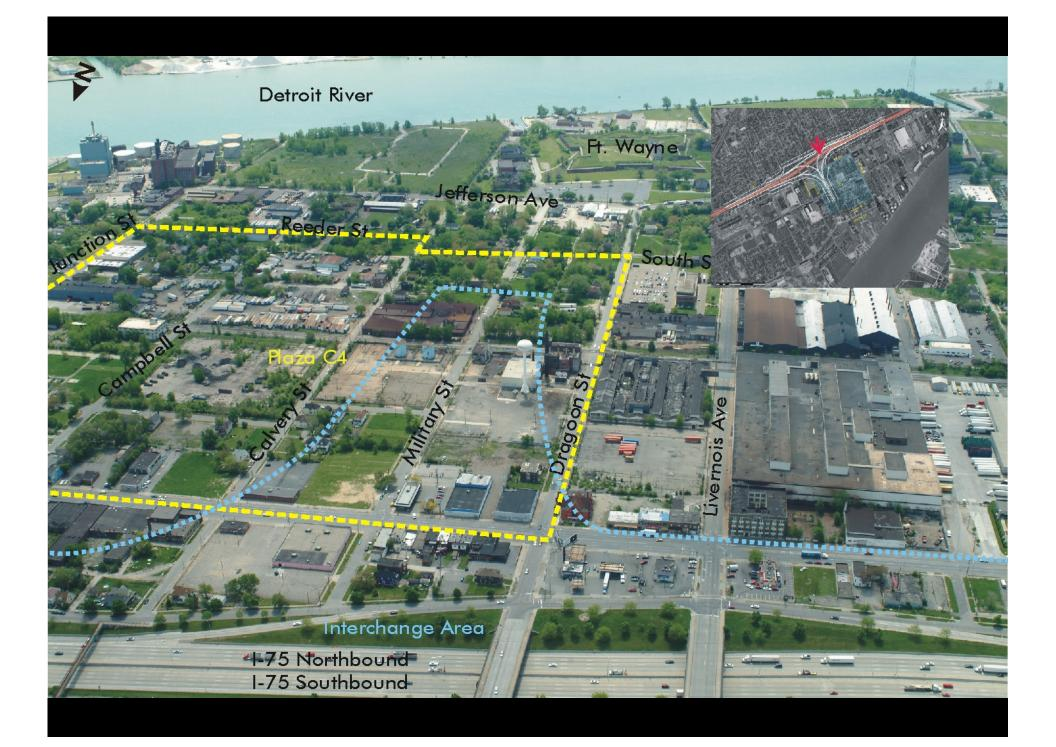
DELRAY EAST

HISTORIC FORT WAYNE

C4 Delray East

















(6) Vacant land

NORTH



INDUSTRIAL



DELRAY

WEST



DELRAY



EAST

HISTORIC FORT WAYNE

DETROIT RIVER

DELRAY EAST C4 - POTENTIAL PLAZA SITE

DETROIT RIVER INTERNATIONAL CROSSING

Location: South of Plat Way Road, West of Junction Street, East of Livernois Avenue, North of West Jeffer-son Avenue, City of Detroit

Plaza Size: Approximately 83.76 acres

This are a contains a limited number of single family de-This areas contents a limited number of single bankly de-lacted houses on small residential bids. The siles con-bains several standards balkings and outdoor storage areas. There are several small vocant residential los scattered throughout this areas. Cubborr storage along with vacant buildings and lead border his also on the household being several residential to both the northwest side. An active rial line forms the northern boundary of he potential place ails.





	LEGE	:ND		
	В	Gante	P	Parks
ı	FA	Federal	SEN	Senior Services
ğ	L	Laundromet	AA	Avoidance Area
ğ	M	Museum	CTYH	CityHall
Ž	PW	Places of Worship	HMLS	Homeless Shelter
	SHOP	Shopping	MED	Medical Fadily
	TPP	Third Party Places	PS	Police Station
9	CEM	Cemetery	80	School
Ŋ	FS	Fire Stations	OA	OpportunityArea
Б	LB	Library	UN 15. 31	

THE CORRADINO GROUP

@Abondoned building

