Appendix E

Photographs:

- Photographs for Alternative 1A
- Photographs for Alternative 1B
- Photographs for Alternative 2A
- Photographs for Alternative 2B
- Photographs for Alternative 3
- Photographs for The Parkway

May 2008

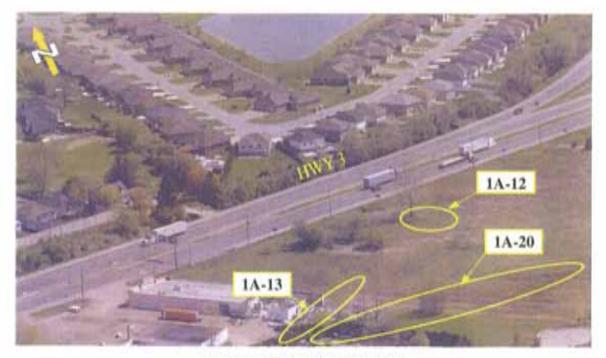
Appendix E.1

Photographs for Alternative 1A

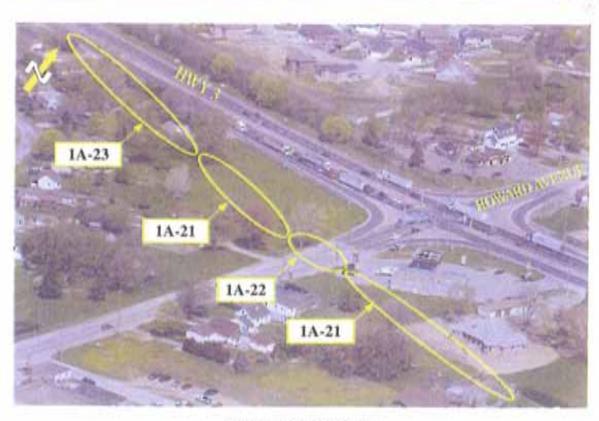
Photographs for Alternative 1A



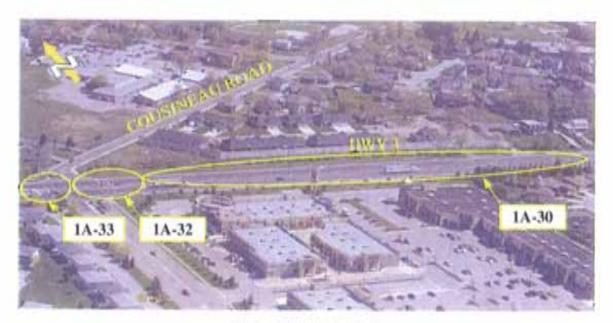
HWY 401 BETWEEN NORTH TALBOT RD, AND HWY 3



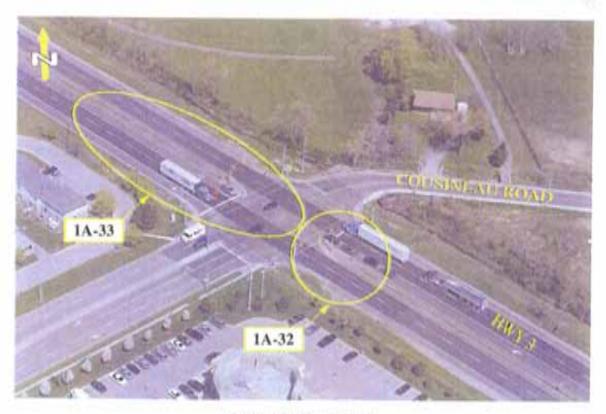
HWY 3 AT EAST OF HOWARD AVENUE



HWY 3 / HOWARD AVENUE



HWY 3 / COUSINEAU ROAD



HWY 3 / COUSINEAU ROAD



HWY 3 WEST OF COUSINEAU ROAD



HWY 3 - BETWEEN ST.CLAIR COLLEGE AND HURON CHURCH LINE



HWY 3 / CAHILL DRAIN - EAST OF HURON CHURCH LINE

February 2007



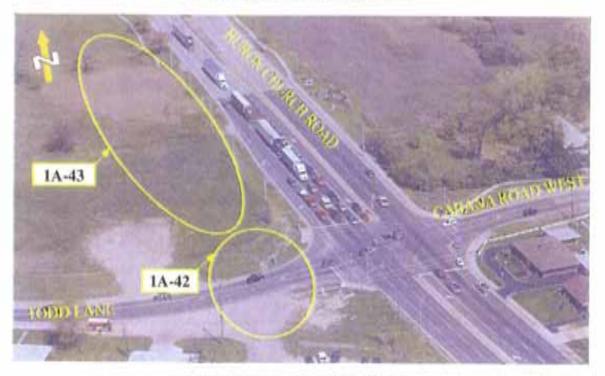
HWY 3 / LENNON DRAIN - EAST OF HURON CHURCH LINE



HWY 3 / HURON CHURCH LINE



HWY 3 - EAST OF CABANA ROAD WEST



HURON CHURCH ROAD / CABANA ROAD WEST



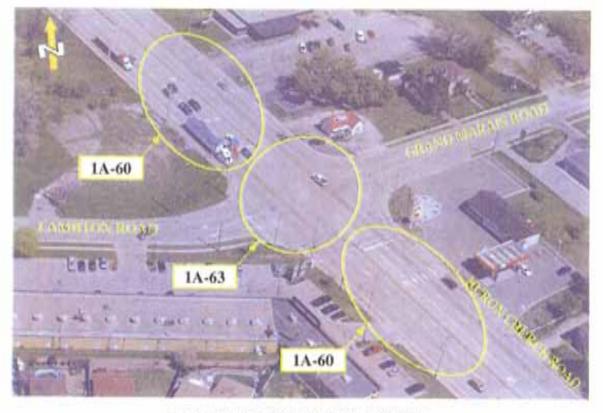
HURON CHURCH ROAD - WEST OF CABANA ROAD WEST



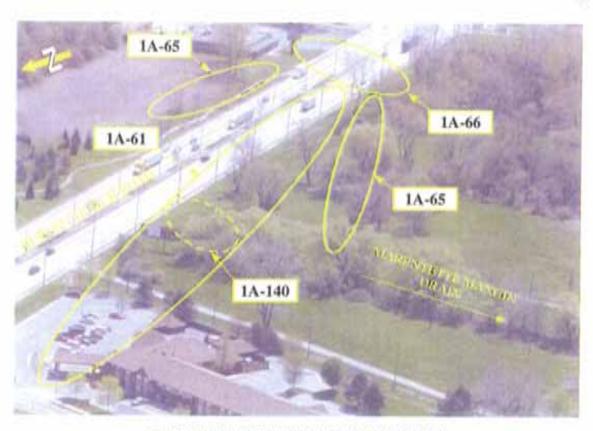
HURON CHURCH ROAD - TURKEY CREEK



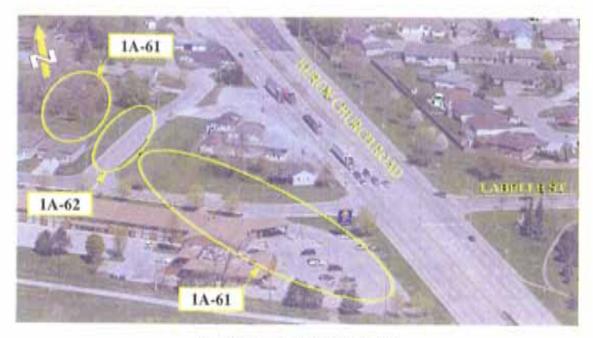
HURON CHURCH ROAD BRIDGE OVER TURKEY CREEK



HURON CHURCH ROAD / GRAND MARAIS ROAD



HURON CHURCH ROAD / MARENTETTE MANGIN DRAIN



HURON CHURCH ROAD / LABELLE ST

February 2007




HURON CHURCH ROAD - EAST OF E.C.ROW EXPRESSWAY



E.C.ROW EXPRESSWAY / BASIN DRAIN



E.C.ROW EXPRESSWAY / MALDEN ROAD



E.C.ROW EXPRESSWAY / MATCHETTE ROAD



E.C.ROW EXPRESSWAY / OJIBWAY PARKWAY

May 2008


Appendix E.2

Photographs for Alternative 1B

Photographs for Alternative 1B



HWY 401 BETWEEN NORTH TALBOT RD. AND HWY 3



HWY 3 AT EAST OF HOWARD AVENUE

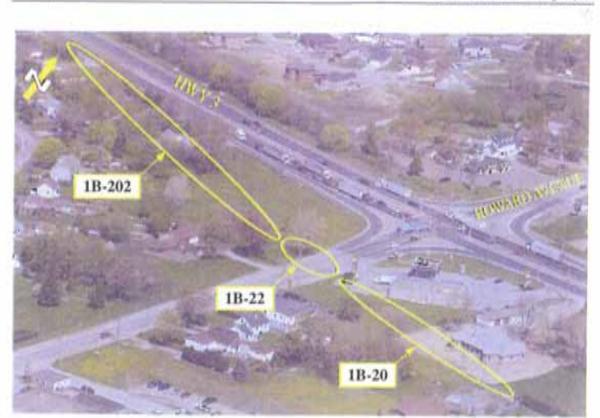
Detroit River International Crossing Study

Page 1

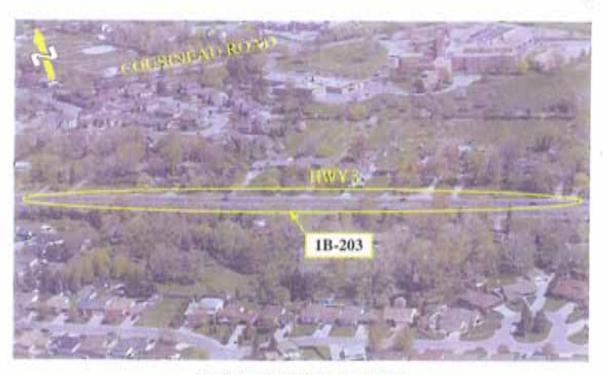
HWY 3 AT WEST OF HOWARD AVENUE



HWY 3 / HOWARD AVENUE



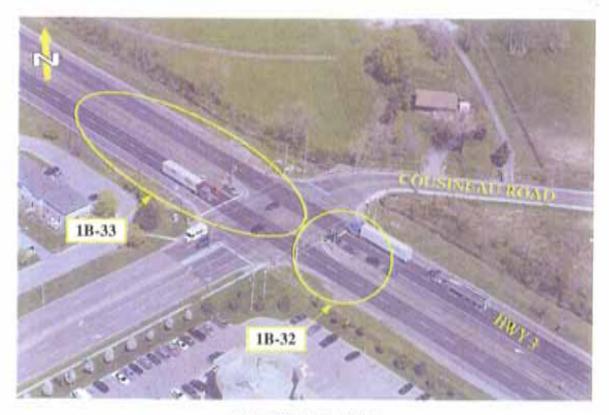
February 2007



HWY 3 AT EAST OF COUSINEAU ROAD



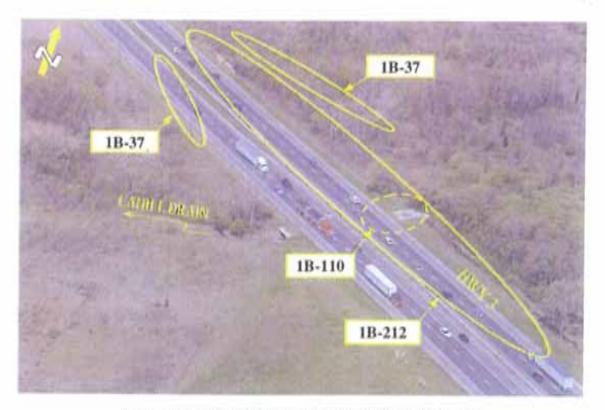
HWY 3 / EAST OF COUSINEAU ROAD



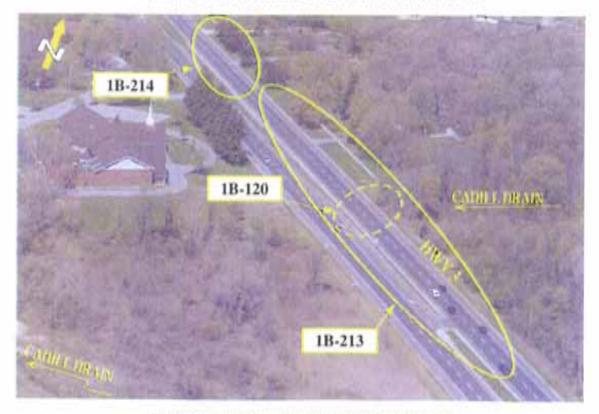
HWY 3 / COUSINEAU ROAD



HWY 3 WEST OF COUSINEAU ROAD

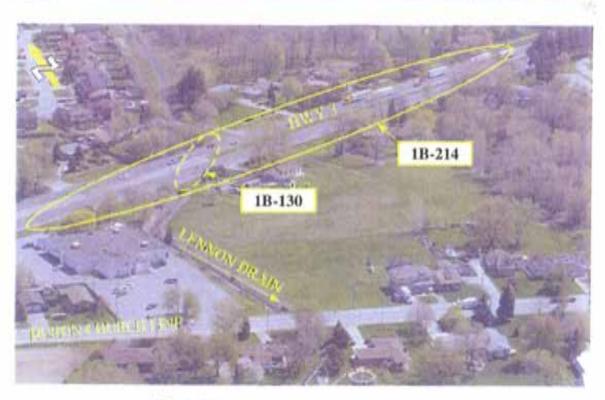


HWY 3 - BETWEEN ST.CLAIR COLLEGE AND HURON CHURCH LINE



HWY 3 / CAHILL DRAIN - EAST OF HURON CHURCH LINE

February 2007



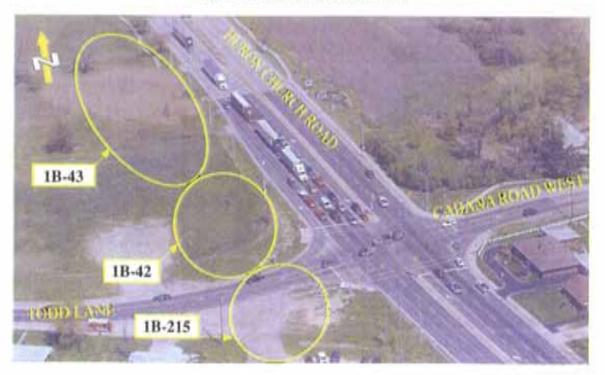
HWY 3 / LENNON DRAIN - EAST OF HURON CHURCH LINE



HWY 3 / HURON CHURCH LINE



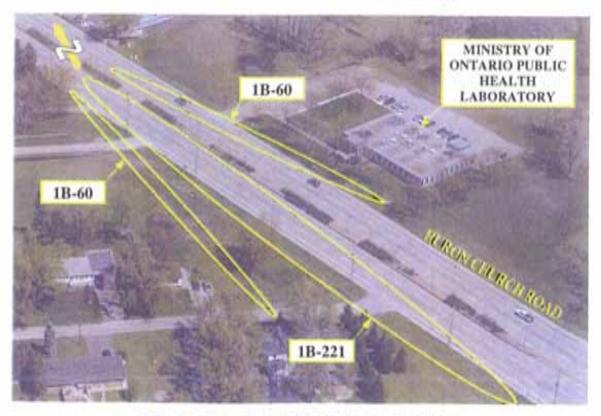
HWY 3 - EAST OF CABANA ROAD WEST



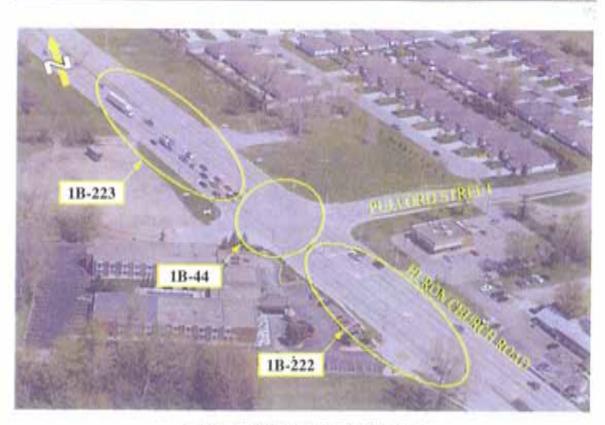
HURON CHURCH ROAD / CABANA ROAD WEST



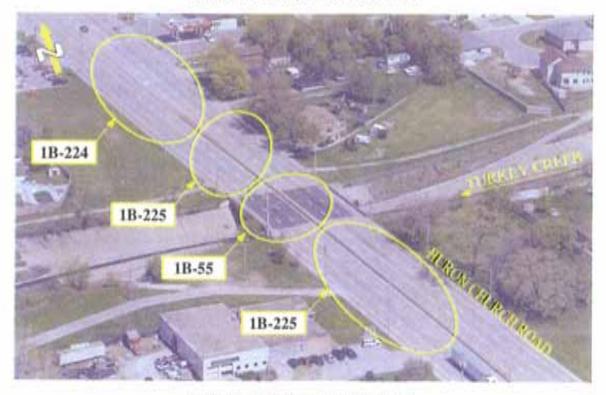
HURON CHURCH ROAD - WEST OF CABANA ROAD WEST



HURON CHURCH ROAD - WEST OF CABANA ROAD WEST




HURON CHURCH ROAD - PULFORD STREET



HURON CHURCH ROAD - TURKEY CREEK

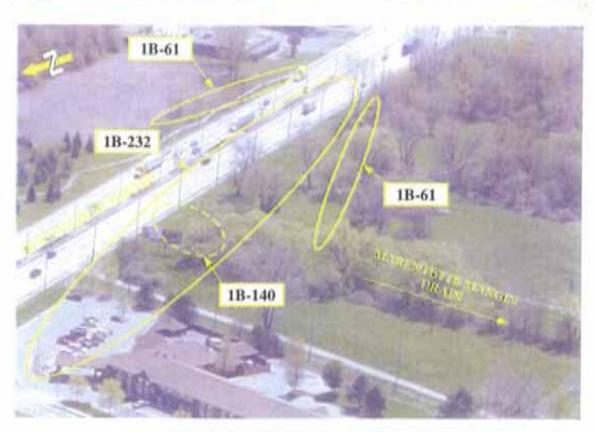


HURON CHURCH ROAD BRIDGE OVER TURKEY CREEK



HURON CHURCH ROAD / GRAND MARAIS ROAD

February 2007



HURON CHURCH ROAD / MARENTETTE MANGIN DRAIN



HURON CHURCH ROAD / LABELLE ST

February 2007

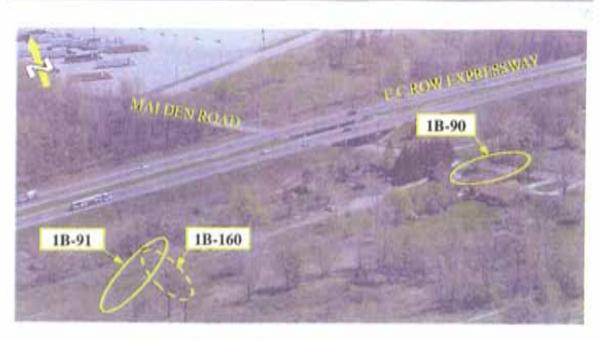
Draft Structural Planning Report



HURON CHURCH ROAD - EAST OF E.C.ROW EXPRESSWAY



E.C.ROW EXPRESSWAY / BASIN DRAIN



E.C.ROW EXPRESSWAY / MALDEN ROAD



E.C.ROW EXPRESSWAY / MATCHETTE ROAD



E.C.ROW EXPRESSWAY / OJIBWAY PARKWAY

May 2008

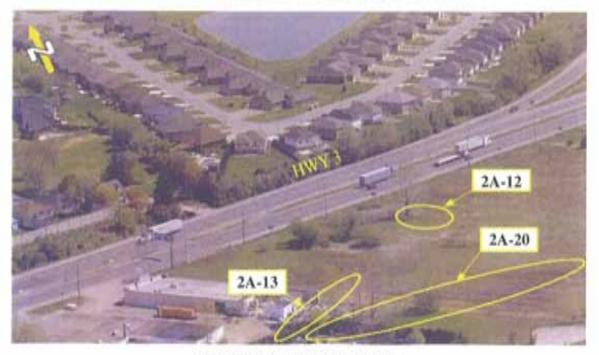
Appendix E.3

Photographs for Alternative 2A

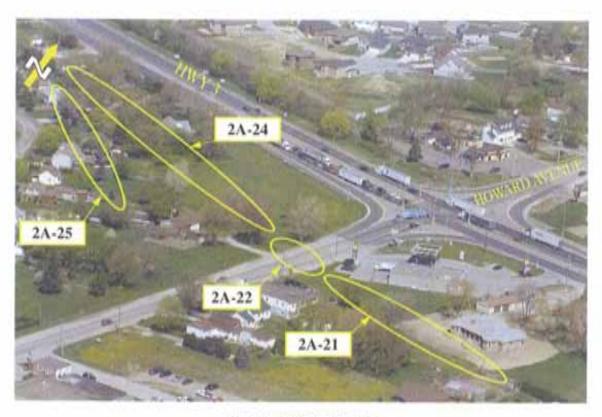
Photographs for Alternative 2A



HWY 401 BETWEEN NORTH TALBOT RD. AND HWY 3



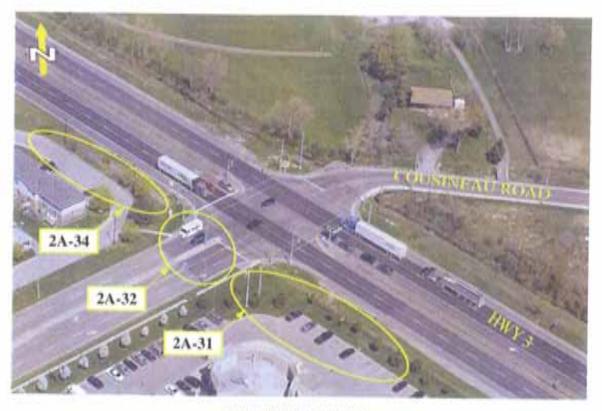
HWY 3 AT EAST OF HOWARD AVENUE




HWY 3 / HOWARD AVENUE



HWY 3 / EAST OF COUSINEAU ROAD



HWY 3 / COUSINEAU ROAD



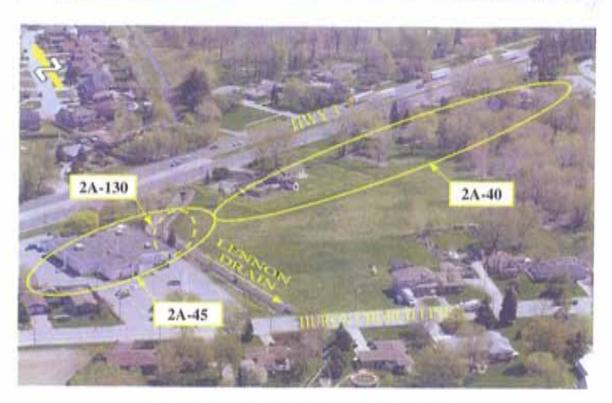
HWY 3 WEST OF COUSINEAU ROAD



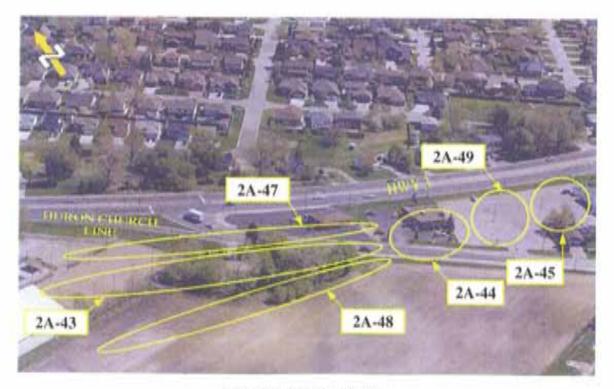
HWY 3 - BETWEEN ST.CLAIR COLLEGE AND HURON CHURCH LINE



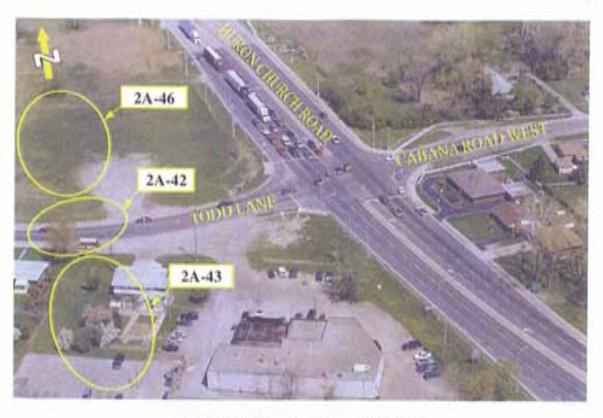
HWY 3 / CAHILL DRAIN - EAST OF HURON CHURCH LINE




HWY 3 / LENNON DRAIN - EAST OF HURON CHURCH LINE



HWY 3 / HURON CHURCH LINE



HURON CHURCH ROAD / CABANA ROAD WEST



HURON CHURCH ROAD - WEST OF CABANA ROAD WEST

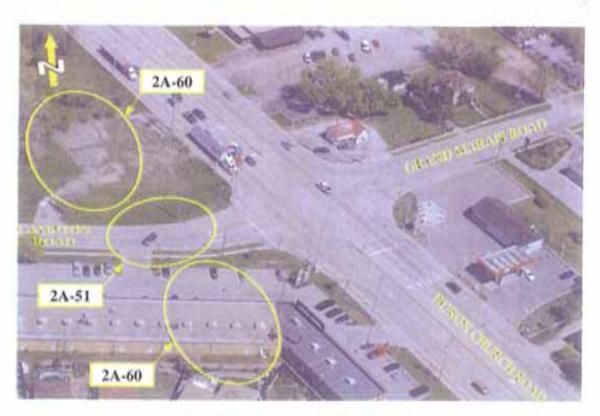


HURON CHURCH ROAD - TURKEY CREEK

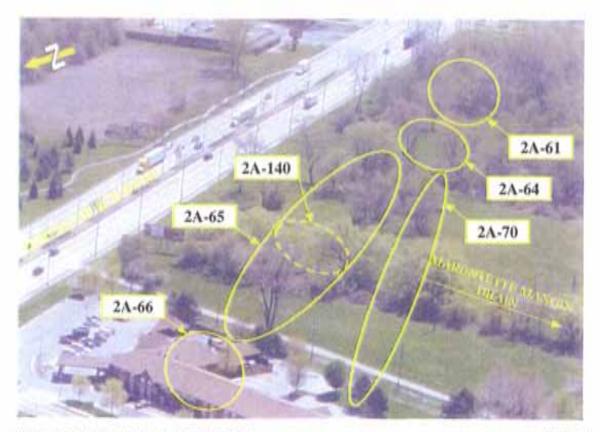


HURON CHURCH ROAD BRIDGE OVER TURKEY CREEK

February 2007



HURON CHURCH ROAD / GRAND MARAIS ROAD



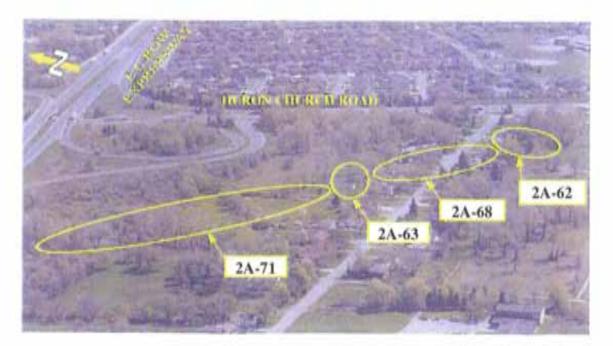
Detroit River International Crossing Study

Page 8



HURON CHURCH ROAD / MARENTETTE MANGIN DRAIN

HURON CHURCH ROAD / LABELLE ST



HURON CHURCH ROAD - EAST OF E.C.ROW EXPRESSWAY



E.C.ROW EXPRESSWAY / BASIN DRAIN



E.C.ROW EXPRESSWAY / MALDEN ROAD



E.C.ROW EXPRESSWAY / OJIBWAY PARKWAY

May 2008

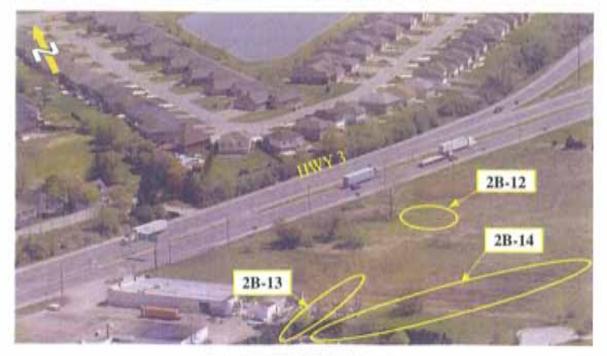
Appendix E.4

Photographs for Alternative 2B

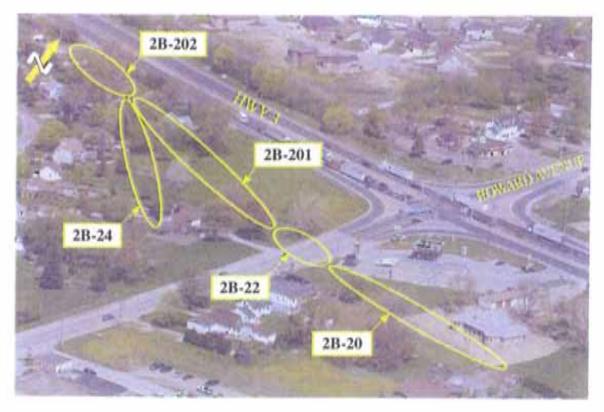
Photographs for Alternative 2B



HWY 401 BETWEEN NORTH TALBOT RD. AND HWY 3



HWY 3 AT EAST OF HOWARD AVENUE



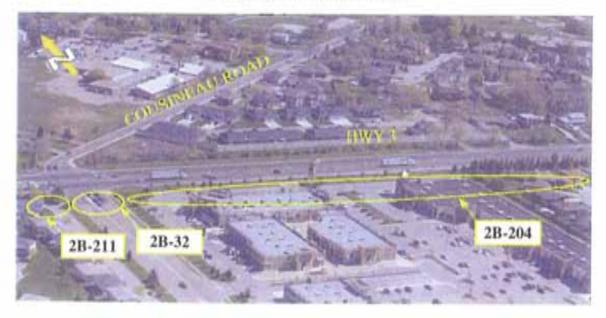
HWY 3 / HOWARD AVENUE



HWY 3 AT WEST OF HOWARD AVENUE



HWY 3 AT EAST OF COUSINEAU ROAD



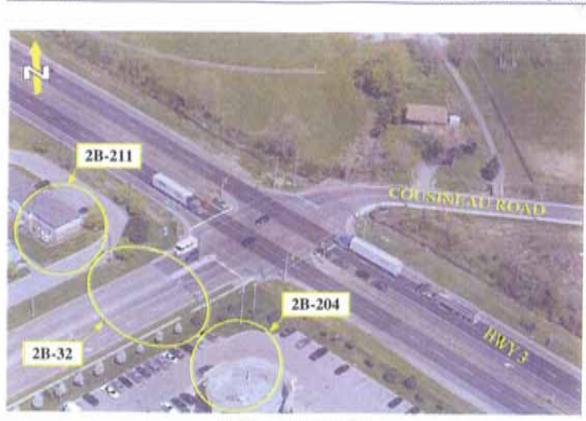
HWY 3 / EAST OF COUSINEAU ROAD

PARTICULAR AND AND ADDRESS OF THE SPECIAL SECTION


HWY 3 WEST OF COUSINEAU ROAD

B-211

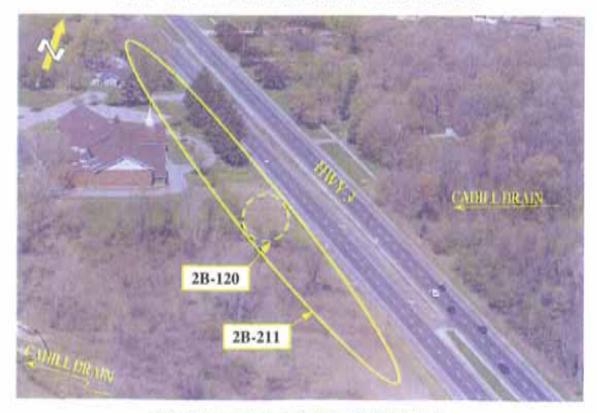
HWY 3 / COUSINEAU ROAD



February 2007



HWY 3 - BETWEEN ST.CLAIR COLLEGE AND HURON CHURCH LINE



HWY 3 / CAHILL DRAIN - EAST OF HURON CHURCH LINE

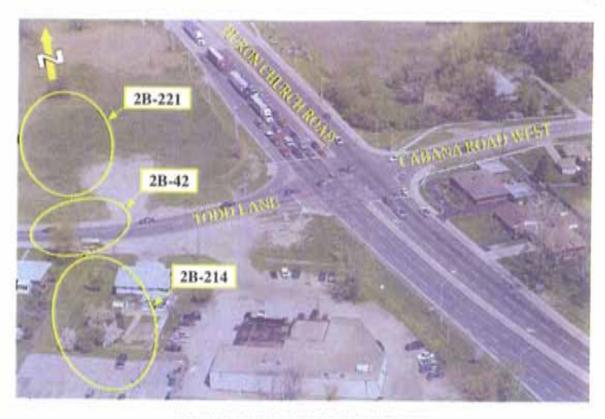


HWY 3 / LENNON DRAIN - EAST OF HURON CHURCH LINE

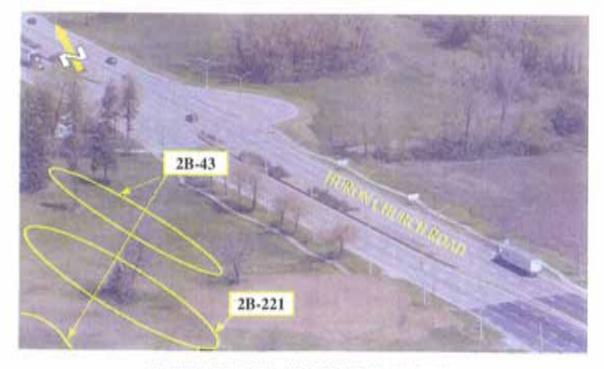


HWY 3 / HURON CHURCH LINE

February 2007



HURON CHURCH ROAD / CABANA ROAD WEST



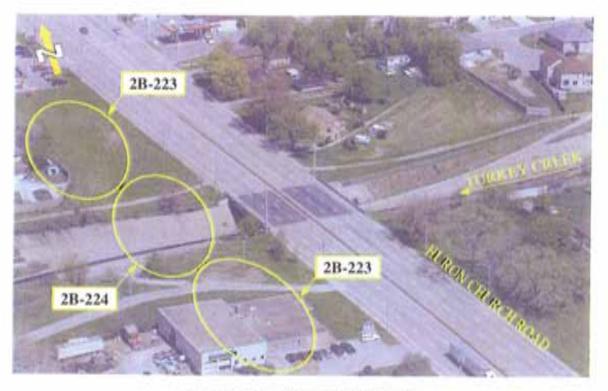
HURON CHURCH ROAD - WEST OF CABANA ROAD WEST



HURON CHURCH ROAD - WEST OF CABANA ROAD WEST



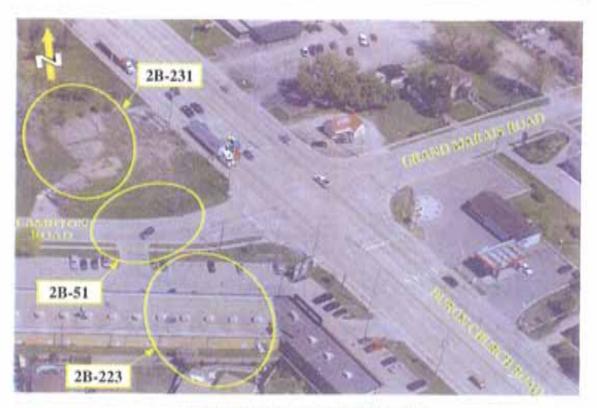
HURON CHURCH ROAD - PULFORD STREET



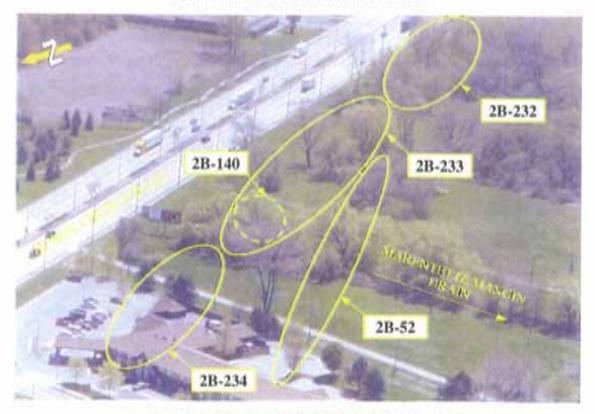
HURON CHURCH ROAD - TURKEY CREEK



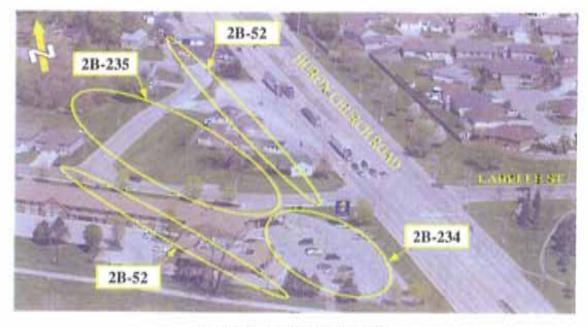
HURON CHURCH ROAD BRIDGE OVER TURKEY CREEK



HURON CHURCH ROAD / GRAND MARAIS ROAD



HURON CHURCH ROAD / MARENTETTE MANGIN DRAIN



HURON CHURCH ROAD / LABELLE ST



HURON CHURCH ROAD - EAST OF E.C.ROW EXPRESSWAY



E.C.ROW EXPRESSWAY / BASIN DRAIN



E.C.ROW EXPRESSWAY / MALDEN ROAD



E.C.ROW EXPRESSWAY / MATCHETTE ROAD



E.C.ROW EXPRESSWAY / OJIBWAY PARKWAY

May 2008

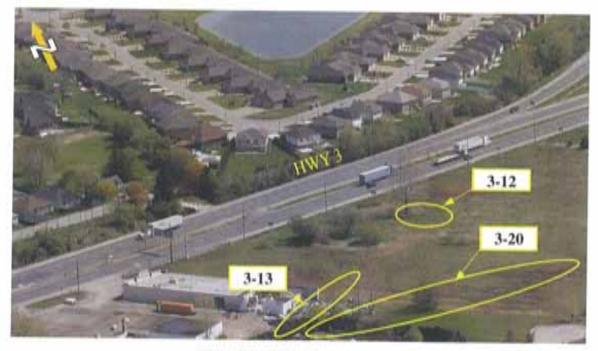
Appendix E.5

Photographs for Alternative 3

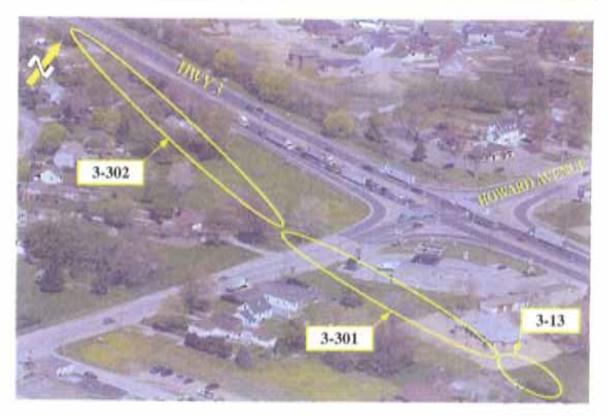
Photographs for Alternative 3



HWY 401 BETWEEN NORTH TALBOT RD. AND HWY 3



HWY 3 AT EAST OF HOWARD AVENUE



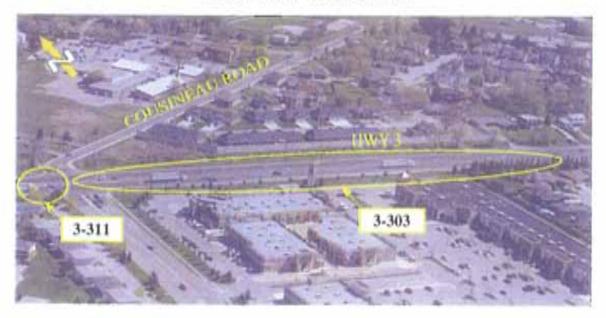
HWY 3 / HOWARD AVENUE



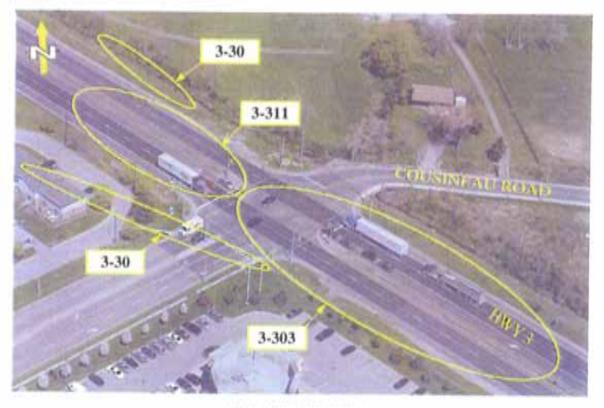
HWY 3 AT WEST OF HOWARD AVENUE



HWY 3 AT EAST OF COUSINEAU ROAD



HWY 3 / EAST OF COUSINEAU ROAD



HWY 3 / COUSINEAU ROAD



HWY 3 WEST OF COUSINEAU ROAD



HWY 3 - BETWEEN ST.CLAIR COLLEGE AND HURON CHURCH LINE



HWY 3 / CAHILL DRAIN - EAST OF HURON CHURCH LINE




HWY 3 / LENNON DRAIN - EAST OF HURON CHURCH LINE



HWY 3 / HURON CHURCH LINE

February 2007



HWY 3 - EAST OF CABANA ROAD WEST




HURON CHURCH ROAD / CABANA ROAD WEST



HURON CHURCH ROAD - WEST OF CABANA ROAD WEST



HURON CHURCH ROAD - WEST OF CABANA ROAD WEST



HURON CHURCH ROAD - PULFORD STREET



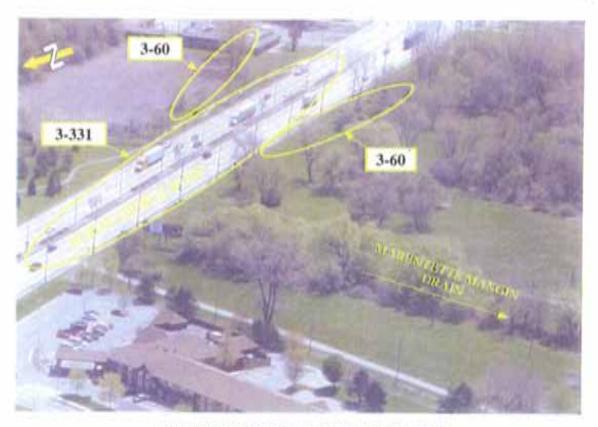
HURON CHURCH ROAD - TURKEY CREEK



HURON CHURCH ROAD BRIDGE OVER TURKEY CREEK



HURON CHURCH ROAD / GRAND MARAIS ROAD



HURON CHURCH ROAD / MARENTETTE MANGIN DRAIN



HURON CHURCH ROAD / LABELLE ST

February 2007



HURON CHURCH ROAD - EAST OF E.C.ROW EXPRESSWAY



E.C.ROW EXPRESSWAY / BASIN DRAIN

February 2007



E.C.ROW EXPRESSWAY / MALDEN ROAD



E.C.ROW EXPRESSWAY / MATCHETTE ROAD



E.C.ROW EXPRESSWAY / OJIBWAY PARKWAY

May 2008

Appendix E.6

Photographs for The Parkway

Photographs for Alternative The Parkway

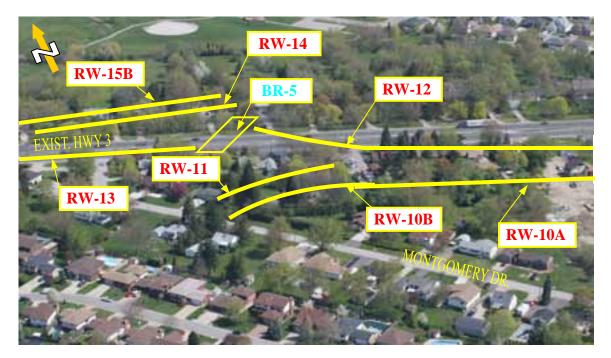
HWY 401 BETWEEN NORTH TALBOT RD. AND EXISTING HWY 3



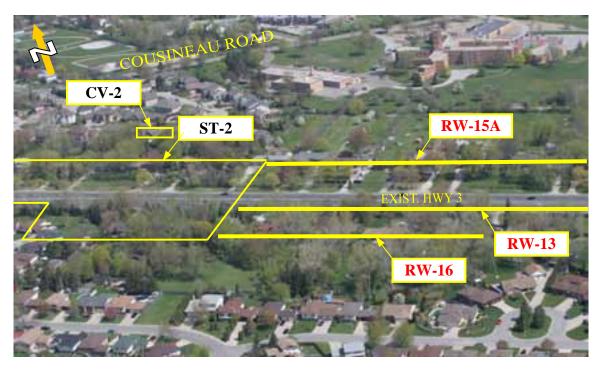
EXISTING HWY 3 AT EAST OF HOWARD AVENUE



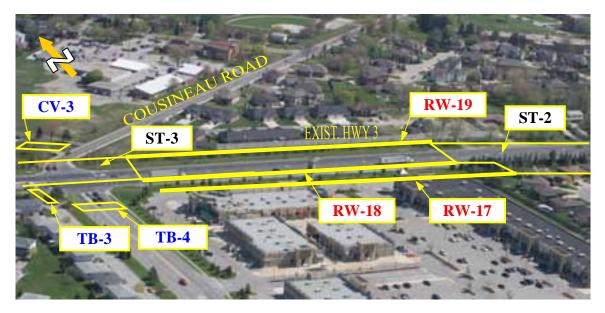
EXISTING HWY 3 / HOWARD AVENUE



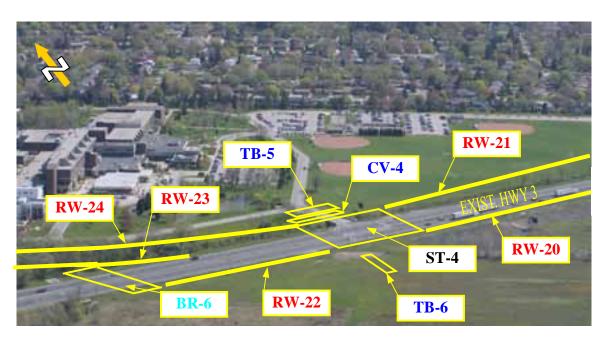
EXISTING HWY 3 AT WEST OF HOWARD AVENUE



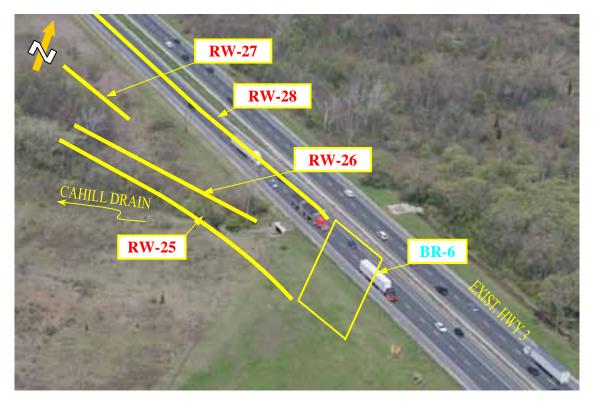
EXISTING HWY 3 AT EAST OF COUSINEAU ROAD



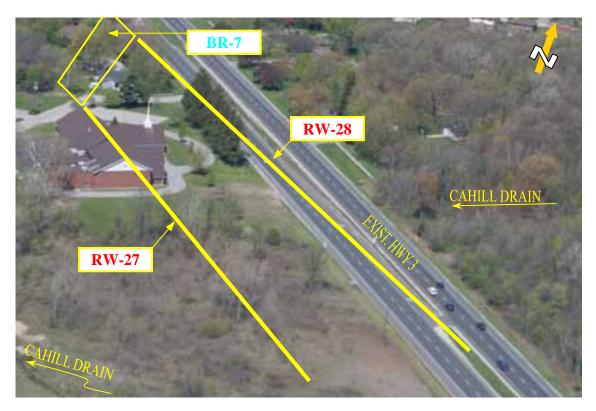
EXISTING HWY 3 / EAST OF COUSINEAU ROAD



EXISTING HWY 3 – BETWEEN COUSINEAU ROAD AND WEST OF ST.CLAIR COLLEGE



EXISTING HWY 3 – BETWEEN ST.CLAIR COLLEGE AND HURON CHURCH LINE



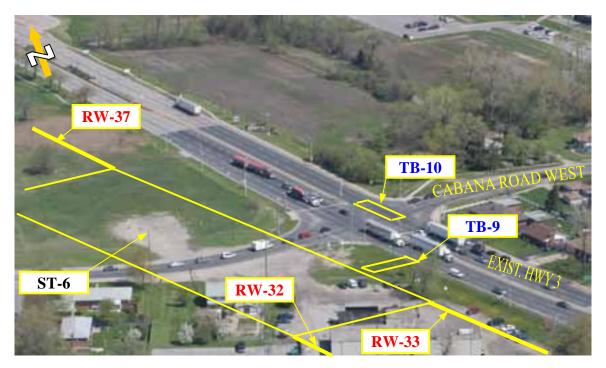
EXISTING HWY 3 / CAHILL DRAIN - EAST OF HURON CHURCH LINE



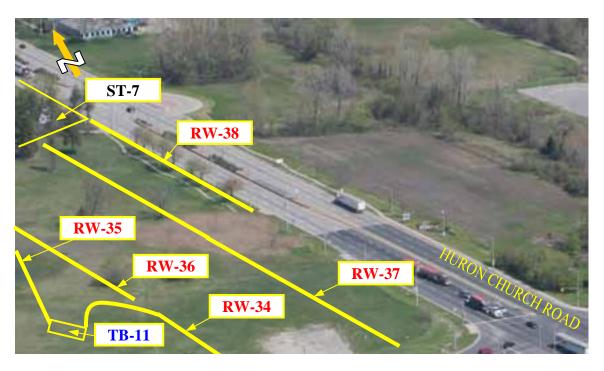
EXISTING HWY 3 / LENNON DRAIN - EAST OF HURON CHURCH LINE



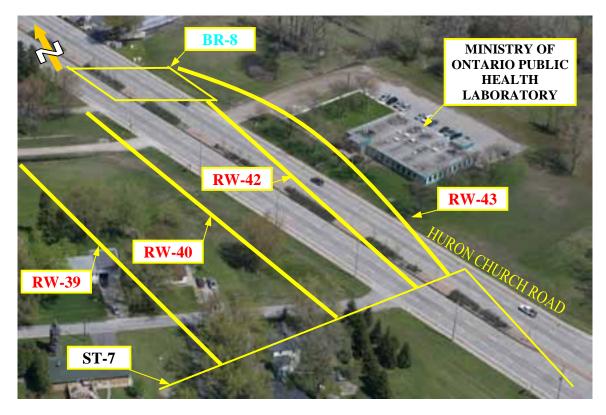
EXISTING HWY 3 / HURON CHURCH LINE



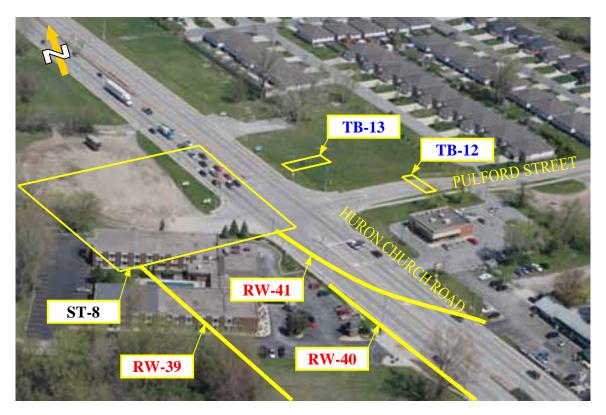
EXISTING HWY 3 - EAST OF CABANA ROAD WEST



HURON CHURCH ROAD - WEST OF CABANA ROAD WEST



HURON CHURCH ROAD – WEST OF CABANA ROAD WEST



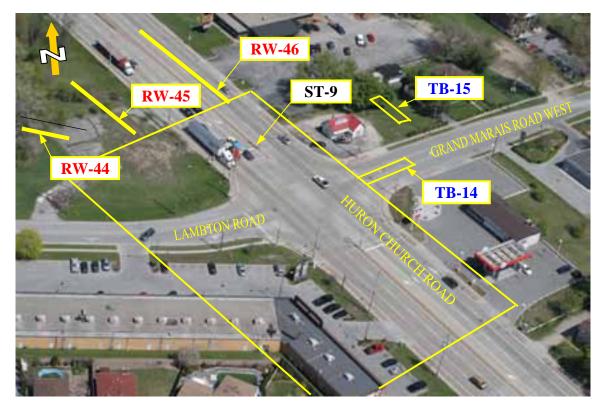
HURON CHURCH ROAD – PULFORD STREET



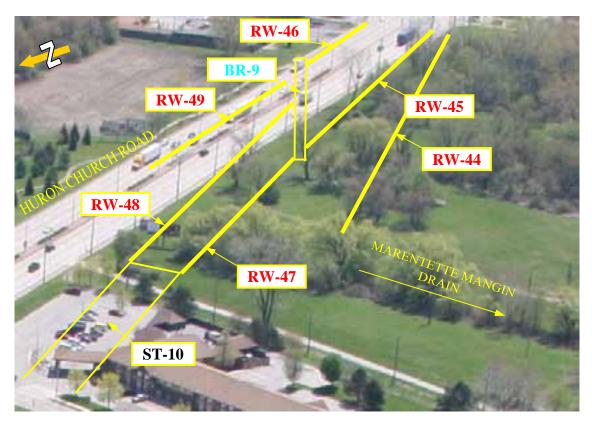
HURON CHURCH ROAD – TURKEY CREEK



EXISTING HURON CHURCH ROAD BRIDGE OVER TURKEY CREEK



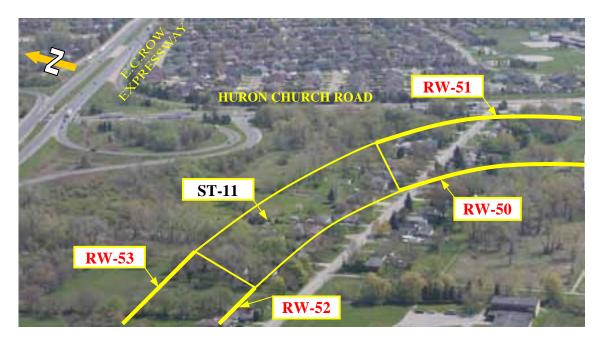
HURON CHURCH ROAD / GRAND MARAIS ROAD WEST



HURON CHURCH ROAD / MARENTETTE MANGIN DRAIN



HURON CHURCH ROAD / LABELLE ST



HURON CHURCH ROAD – EAST OF E.C.ROW EXPRESSWAY



E.C.ROW EXPRESSWAY / MALDEN ROAD



E.C.ROW EXPRESSWAY / MATCHETTE ROAD



E.C.ROW EXPRESSWAY / OJIBWAY PARKWAY