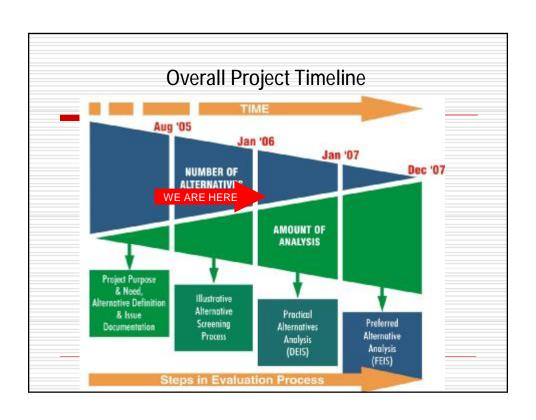
Detroit River International Crossing Study

Public Meetings, 2006 May 9 and 10 Public Workshops

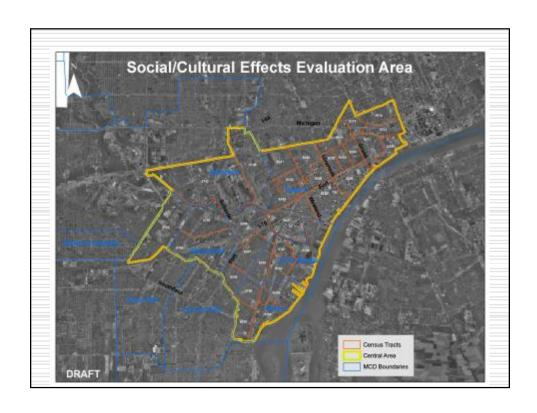


Detroit River International Crossing Study

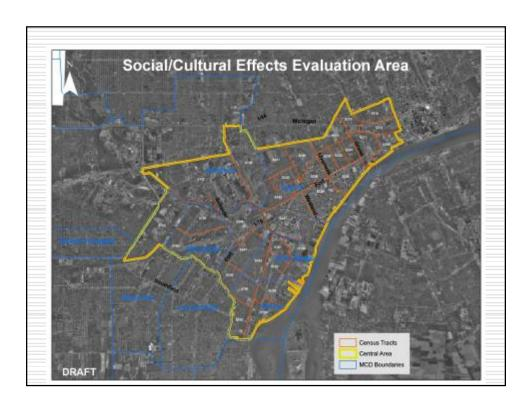
<u>AGENDA</u>

- § Welcome/Introductions (2 minutes)
- § Purpose of Meeting (2 minutes)
- § Introductory Presentation (20 minutes)
- § Working Session (60 minutes)
 - **ü** Videotaping
- § Reporting by Working Group (20 minutes)
- § Questions/Comments
- § Next Steps










Detroit River International Crossing Study

Industrial Development of Delray and Detroit's West Side

Early Nineteenth Century

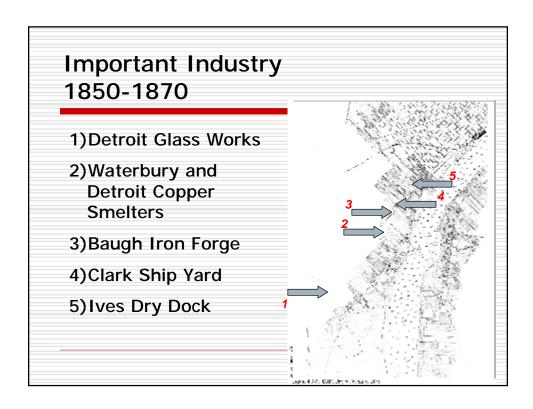
- Open meadow land and wet prairie
- Cattle pastures and hay fields
- Wood lots dominated by oaks
- Wood used for ship building along the Rouge River

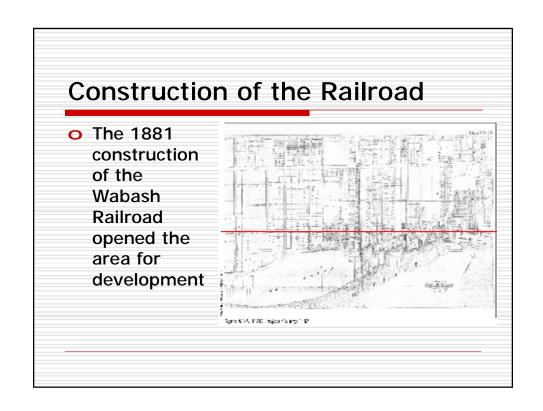


1850 through 1870

- Large farms broken into residential subdivisions
- Industry along waterfront
- Fort Wayne still largely unoccupied








Railroads Expand Area Growth and Industry



Michigan Carbon
 Works locates on the
 Rouge rail crossing

Railroads Expand Area Growth and Industry

O Detroit Copper & Brass Rolling
Mills relocates to the rail crossing at McKinstry
Avenue



Railroads Expand Area Growth and Industry

O In 1884, the Michigan State Fair and later the Detroit Internationa I Fair and Exposition Grounds were located in the area

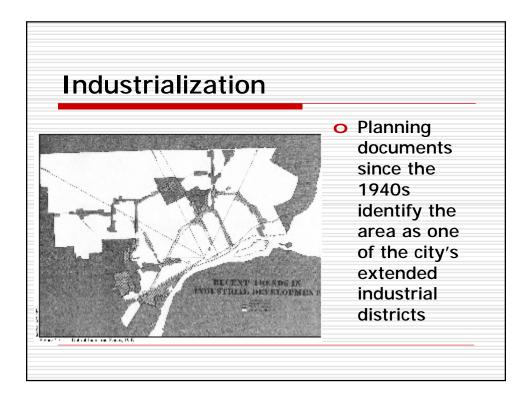


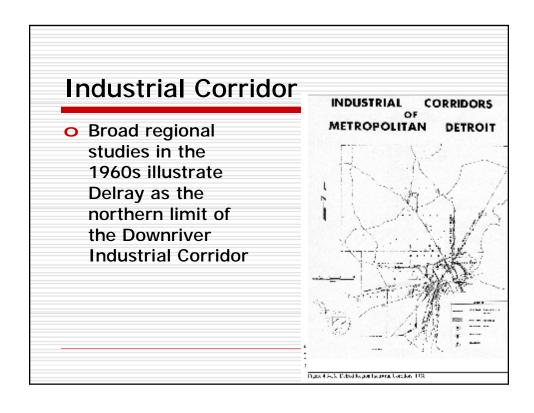
logari-1-5. Ditak regmeda 19

Industrialization

- Large scale coke production
- Local steel production
- Construction
 of Ford Motor
 Company
 Rouge Foundry







Detroit River International Crossing Study QUESTIONS?