
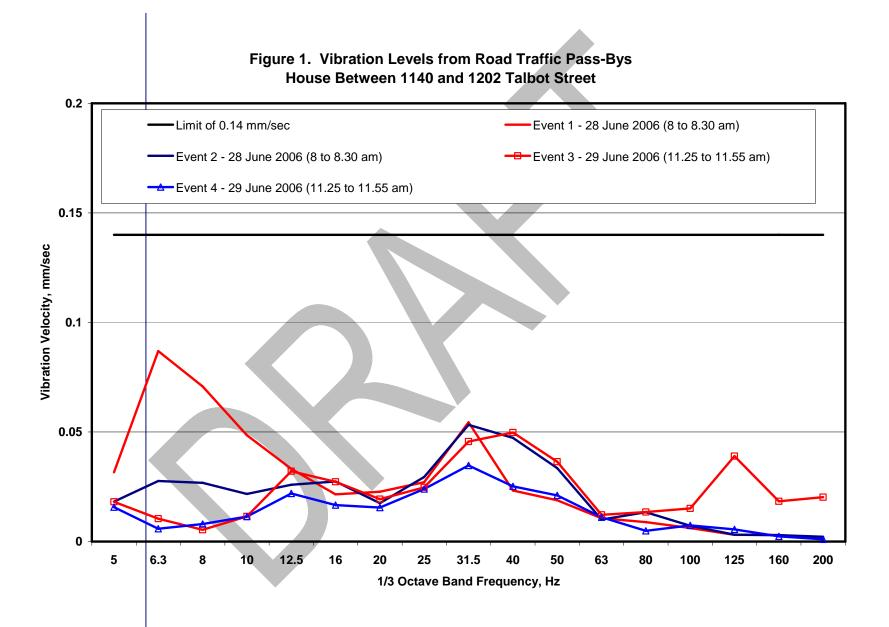
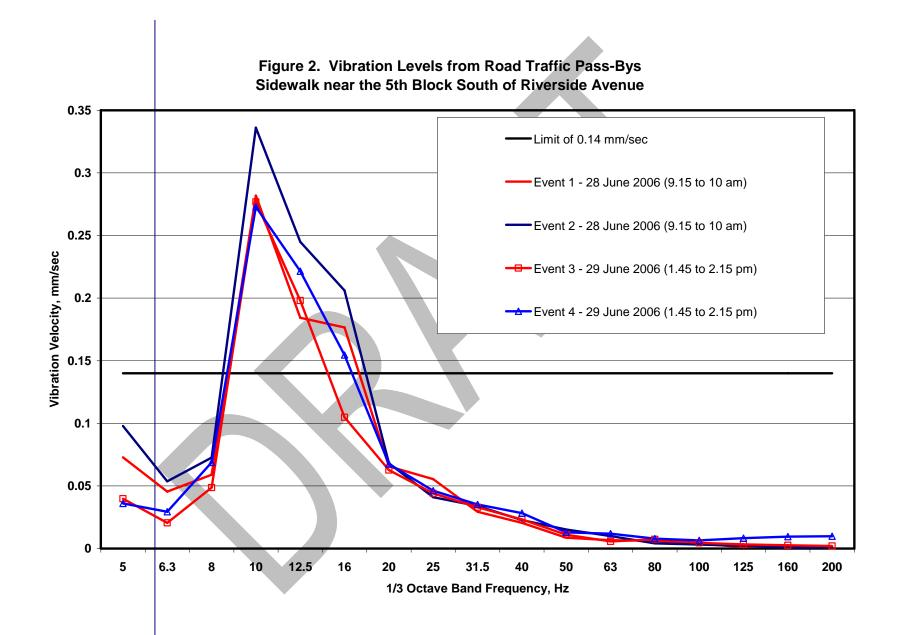
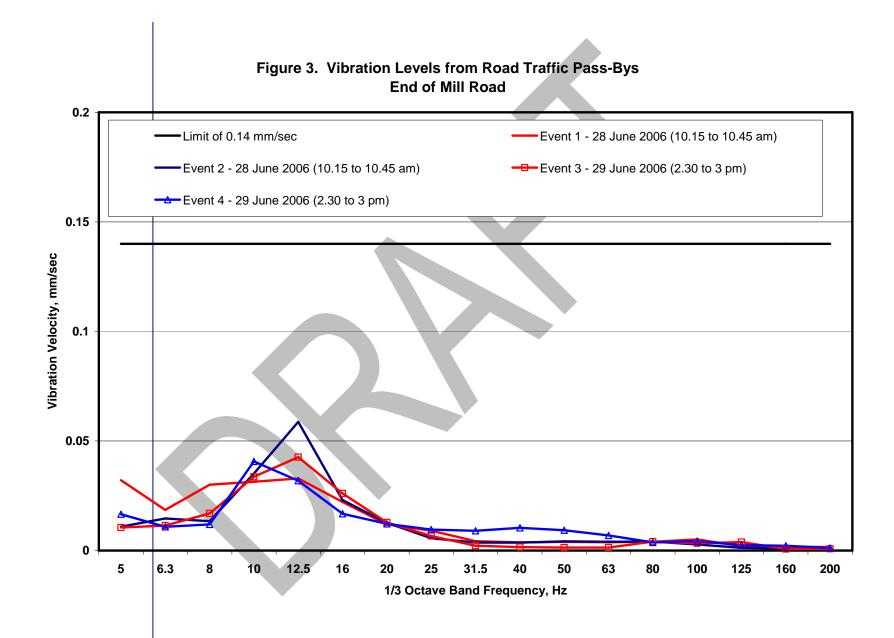
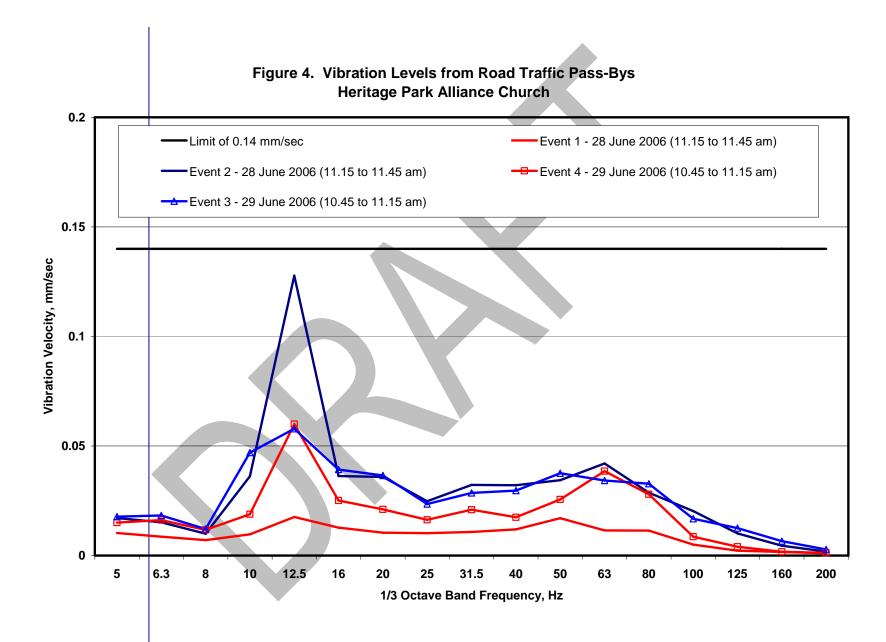
Appendix E – Baseline Vibration Monitoring Results (2006)

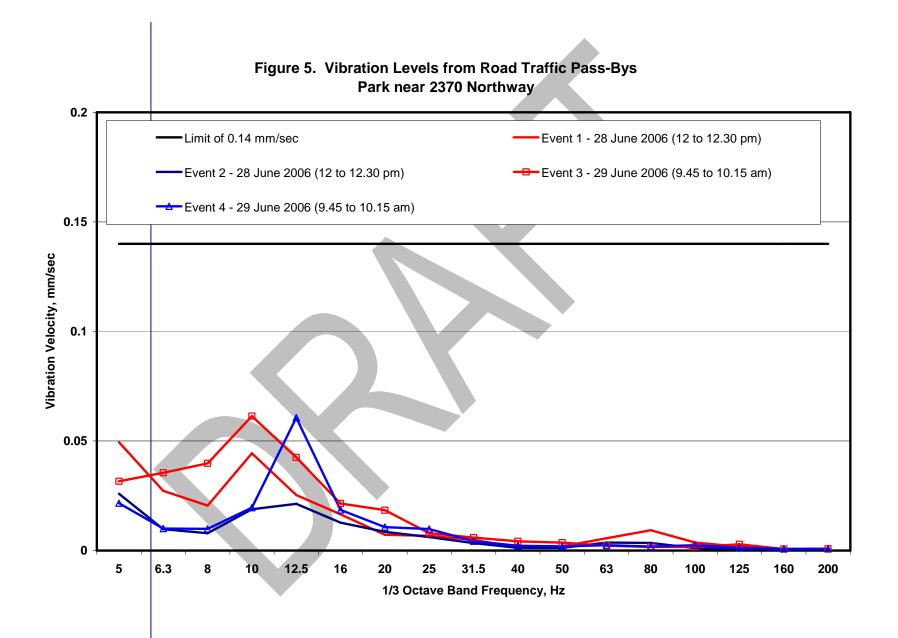


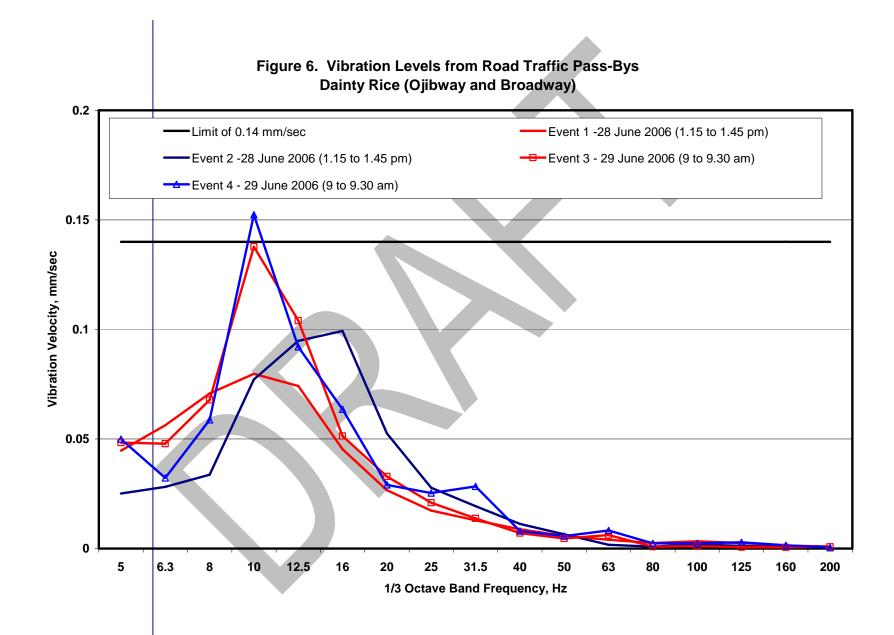


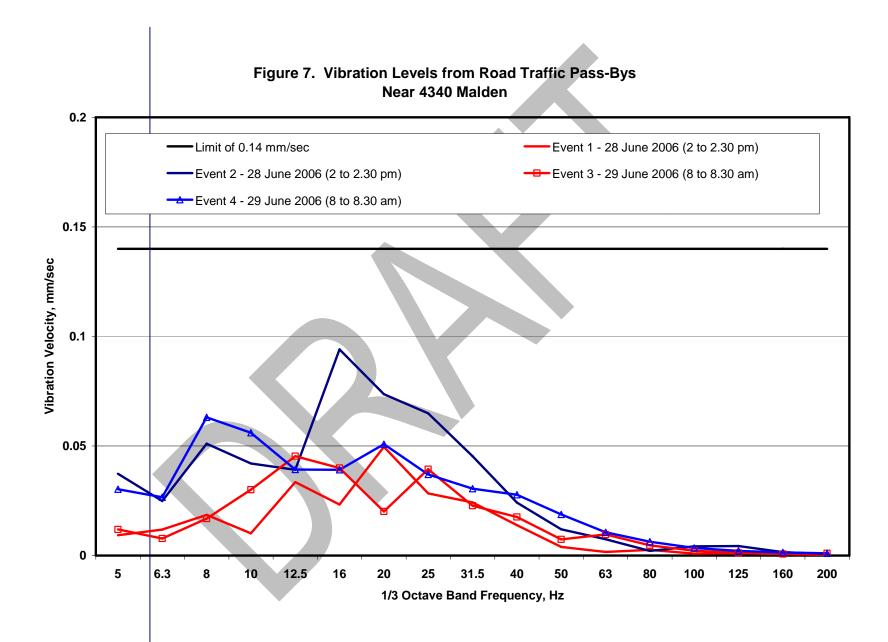


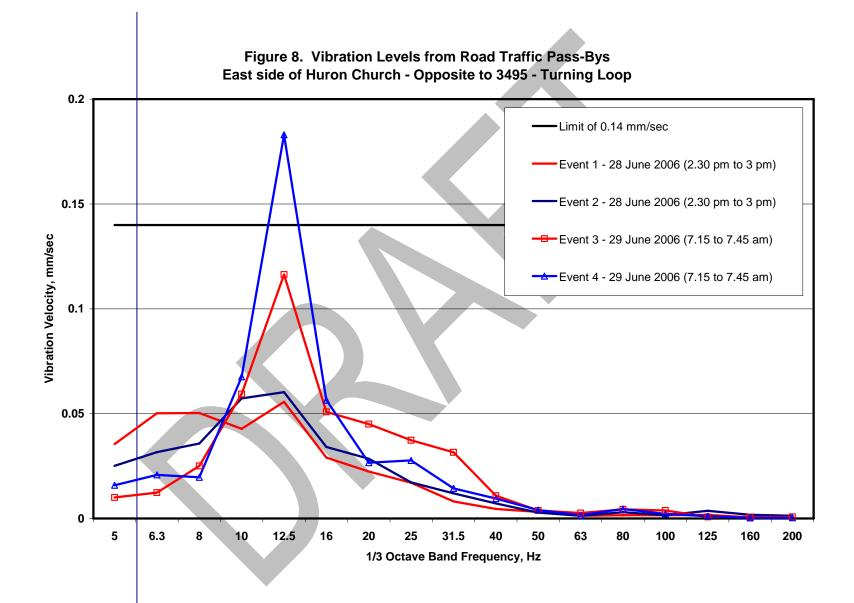


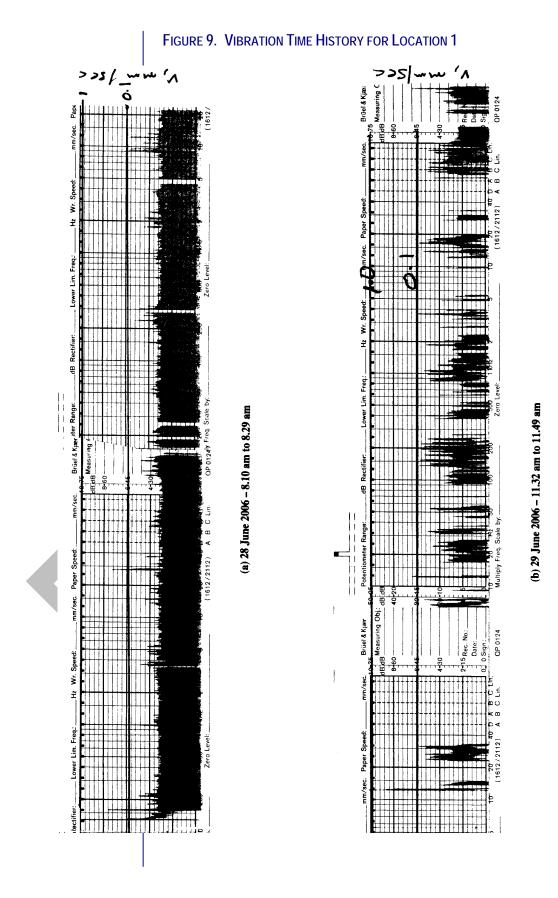






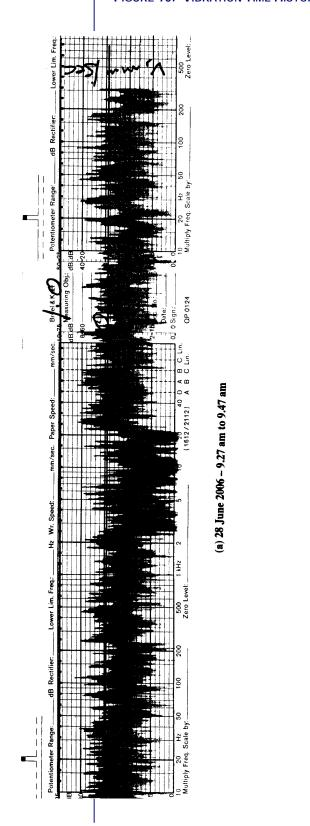






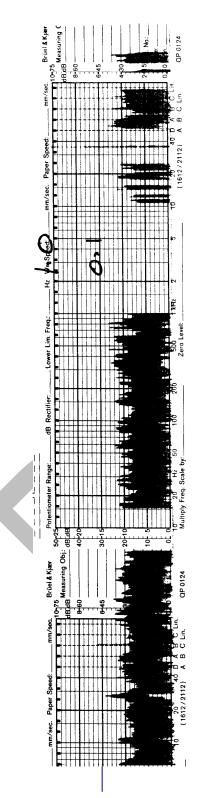
**Detroit River International Crossing Study** 

FIGURE 10. VIBRATION TIME HISTORY FOR LOCATION 2

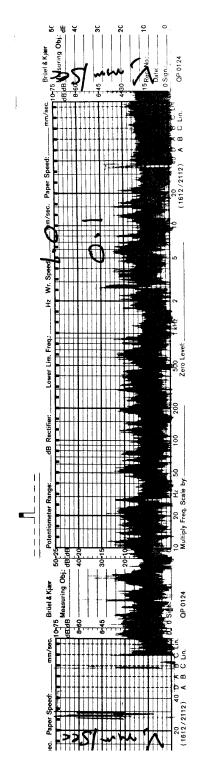


(b) 29 June 2006 - 1.56 pm to 2.10 pm

FIGURE 11. VIBRATION TIME HISTORY FOR LOCATION 3

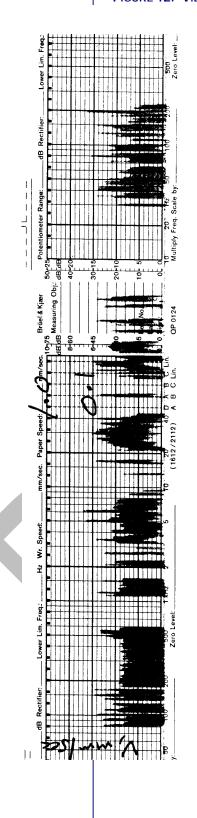


(a) 28 June 2006 - 10.22 am to 10.41 am

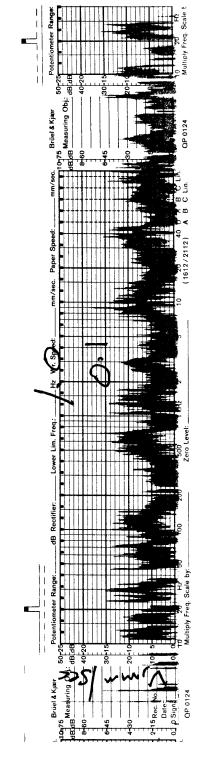


(b) 29 June 2006 - 2.34 pm to 2.49 am

FIGURE 12. VIBRATION TIME HISTORY FOR LOCATION 4

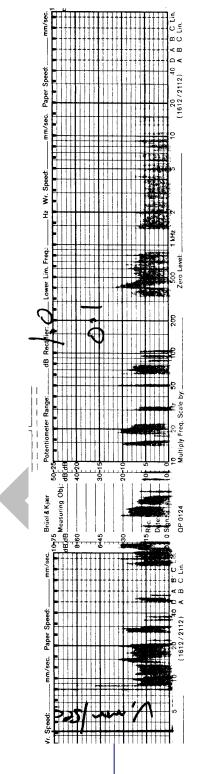


(a) 28 June 2006 - 11.13 am to 11.31 am

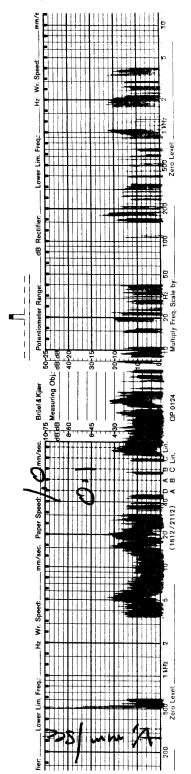


(b) 29 June 2006 - 10.50 am to 11.05 am

FIGURE 13. VIBRATION TIME HISTORY FOR LOCATION 5

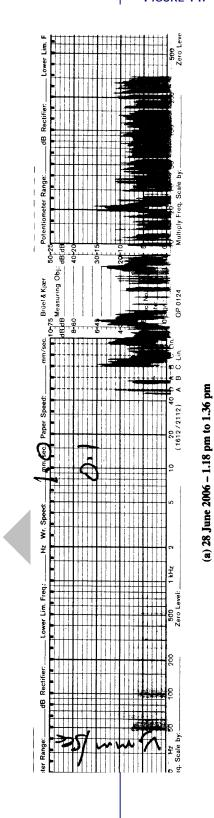


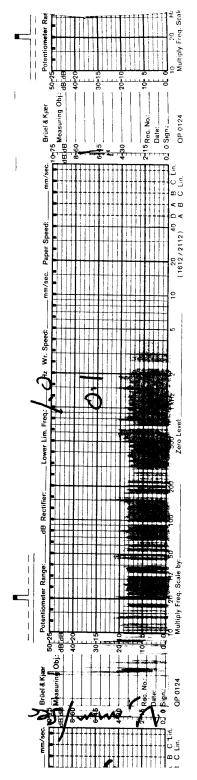
(a) 28 June 2006 - 12.09 pm to 12.27 pm



(b) 29 June 2006 - 11.32 am to 11.49 am

FIGURE 14. VIBRATION TIME HISTORY FOR LOCATION 6





(b) 29 June 2006 - 9.14 am to 9.28 am

FIGURE 15. VIBRATION TIME HISTORY FOR LOCATION 7

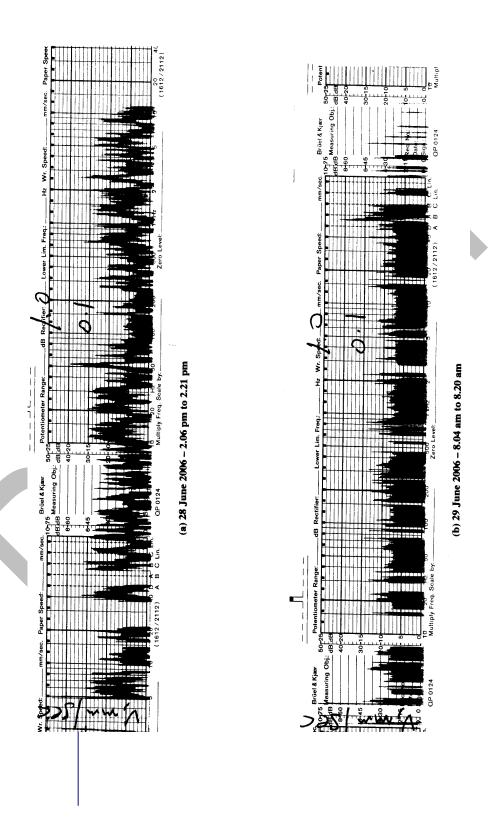


FIGURE 16. VIBRATION TIME HISTORY FOR LOCATION 8

